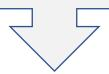
Planning on the January Deer Hunt at Robert Treman or Buttermilk?

Step 1: Licensed Hunters, Enroll in NYS DEC DMFA for Tompkins County

online at http://www.dec.ny.gov/outdoor/82382.html



Step 2: Obtain Permit from our Park to hunt

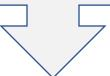
Complete NYS Parks self-issued permit, available on clipboards outside our park offices (Upper and Lower Treman, Upper and Lower Buttermilk). Signed Permit must be with you at all times.



Step 3: Study our hunting area map

Hunting is only permitted in certain sections of the park as

indicated on the NYS Parks hunting map, failure to observe this rule could result in loss of privileges or fines. The double sided, paper map is available just next to the permits on the outside wall of the park offices. Firearms are not permitted



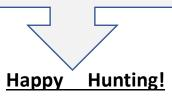
Step 4: Sign in at Park Contact Stations each day you hunt.

The sign in sheets will help us know how many people are using the program, and provide us some information in the event of an emergency



Step 5: Scout, before you hunt!

The question we receive most often, is "Where are the deer??" Deer movements in January are much different than in the typical hunting season. Expect to spend some time observing the woodland areas for tracks, sign, etc if you hope to be successful.



Want more out of our hunting map?

Do you use a smart phone?

Download the free app

"Avenza PDF Reader"

Then get our hunting maps online at our website:

<u>Treman</u>; <u>Buttermilk</u>

(scan QR code to view access links on your phone)

(scan QR code to access these links on your phone)



Once the pdf of the map opens, using the button at the bottom of the browser, "open map in..." and select Avenza PDF reader app.

You should now see your position on our map, and the colored boundaries of the hunting zones!

The brown area is the hunting zone, the green striped area is the NO HUNTING Zone.

Ask Park staff for help!